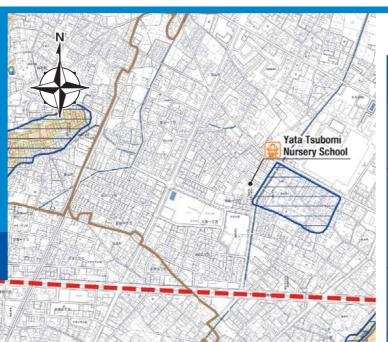
ssued by: 1		5) I SS	AZARD MAP hiki District	
	gement Section, Crisis Managemen	<u></u>	Phone: 0563-65-2137 Date iss	
This map	shows the expected inundation area ar	nd expecte	d inundation area maps when the following rivers are expected inundation area map show the areas and water	
	at are expected to be inundated by the ahagi River System Yahagi River bas	• •	ssible rainfall. Yahagi River system Yahagifurukawa River and Koda River basin	
	(Yahagi River) ed by Ministry of Land, Infrastructure,		(Yahagifurukawa River, Koda River, Sumi River, Ando River) Published by Aichi Prefecture on September 30, 2019	
Transpo Rainfall	ort and Tourism on June 21, 2019 conditions: total rainfall along Yahagi Ri ours: 683 mm	iver	Rainfall conditions: total rainfall along Yahagi River for 48 hours: 683 mm total rainfall along Koda River for 24 hours: 770 mm	
Y	'azaki River System Yazaki River bas (Yazaki River)	sin	Kitahama River System Kitahama River basin (Kitahama River, Ninosawa River)	打開
Rainfall	ed by Aichi Prefecture on April 10, 2020 conditions: total rainfall along Yazaki Ri ours: 836 mm		Published by Aichi Prefecture on April 10, 2020 Rainfall conditions: total rainfall along Kitahama River for 24 hours: 836 mm	
Taka	hama River System Takahama River (Chosen River)	r basin	Yahagi River System Otogawa River basin (Otogawa River)	Contraction of the
Rainfall	ed by Aichi Prefecture on April 10, 2020 conditions: total rainfall along Takaham r 24 hours: 770 mm		Published by Aichi Prefecture on March 26, 2021 Rainfall conditions: total rainfall along Otogawa River for 48 hours: 785 mm	
Ya	awata River System Yawata River ba (Yawata River)	asin	Toba River System Toba River basin (Toba River)	
Rainfall	ed by Aichi Prefecture on December 24, conditions: total rainfall along Yawata R ours: 836 mm		Published by Aichi Prefecture on December 24, 2021 Rainfall conditions: total rainfall along Toba River for 24 hours: 836 mm	
ndex Ma				
				- All



City Hall Terazu Branch (inside Terazu Fureai Center)

Terazu Nursery School

🛃 🛗 Terazu Ele

Komi Nursery School

Terazu Fureai Center

Terazu Junior High Schoo

nentary Schoo

Designated emergency evacuation shelter (designated evacuation shelter) during floods

Elementary	District name (town name, etc.)	Designated emergency evacuation shelter (designated evacuation shelter)		
school district		Facility name	Phone number	
Isshiki Saibu	Isshikicho Akabane, Isshikicho Kaisho, Isshikicho Jimei,	lsshiki Saibu Elementary School	72-8168	
Elementary School District	Isshikicho Hosokawa, Isshikicho Yogashima	lsshiki Saibu Nursery School	72-8568	
Isshiki Chubu Elementary School District		lsshiki Chubu Elementary School	72-8105	
	Isshikicho Ajihama, Isshikicho Ikeda, Isshikicho Tsuigome, Isshikicho Maeno, Isshikicho Isshiki	lsshiki-cho Community Center / Isshiki Regional Center *	72-3411	
Isshiki Nanbu	Isshikicho Ajihama, Isshikicho Koyabu, Isshikicho Isshiki,	lsshiki Nanbu Elementary School	73-6151	
Elementary School District	Isshikicho Sakata Shinden, Isshikicho Nakatozawa, Isshikicho Fujie	Isshiki-cho Gymnasium	73-6187	
Isshiki Tobu Elementary	Isshikicho Ikuta, Isshikicho Otsuka, Isshikicho Sakatejima, Isshikicho Sengen,	Issniki-cho dynniasium	13-0107	
Elementary School District	Isshikicho Sogoro, Isshikicho Noda, Isshikicho Matsukijima	lsshiki Tobu Elementary School *	72-8167	

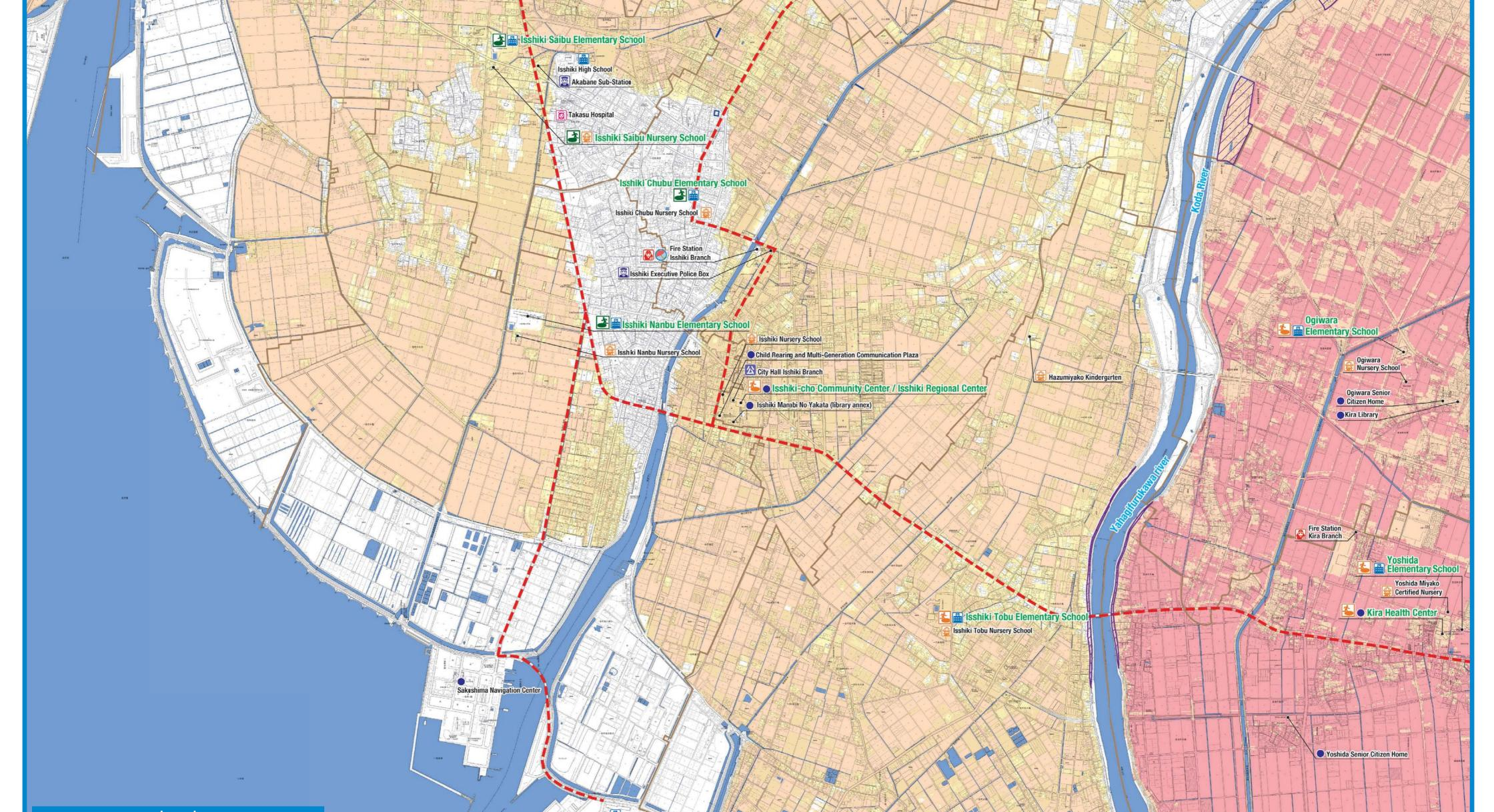
Only district names (town names, etc) are listed where flooding and inundation is expected to occur.

* The first floor of the facilities (school buildings) and the gymnasiums may not be available in the event of a large-scale flood.

Ugaike Sub-Station 🔯

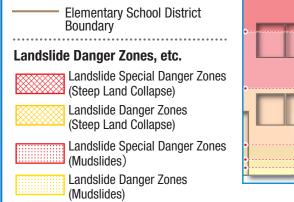


ukuchi Nanbu Elementary School Fukuchi Nanbu Nursery School Fukuchi Fureai Center



eaena

Legend						
Designated emergency evacuation shelter (designated evacuation shelter)	Inundation record Area with a track record of flooding since 1989					
Can be used in the event of a flood						
Limited in the event of a flood (There is a possibility of flooding in the event of a large-scale flood)	Flooding assumption area with a house collapse risk, etc. An area where houses are expected to collapse or the ground is eroded due to the flow of water in the event of a flood.					
City Hall / Branch Office						
🔯 Police Station/Police Box/Sub-Station	Expected Maximum					
🚱 Fire Station	Inundation Depth					
(2) Emergency Hospital	10.0 m or above					
😭 Kindergarten / Nursery School	3.0 ∼ 5.0 m					
 Other Facilities 	1.0 ~ 3.0 m					
Rainfall Observatory	0.5 ~ 1.0 m					
Water Level Measurement Site	0.3 ~ 0.5 m Less than 0.3 m					
Underpass / Underground Passage						
City Boundary	10.0m or above					
Railway	5.0 m∼ 10.0m					
- Emergency Transport Route						
Elementary School District	3.0m~					



Landslide Danger Zones

(Landslide)



5.0**m**

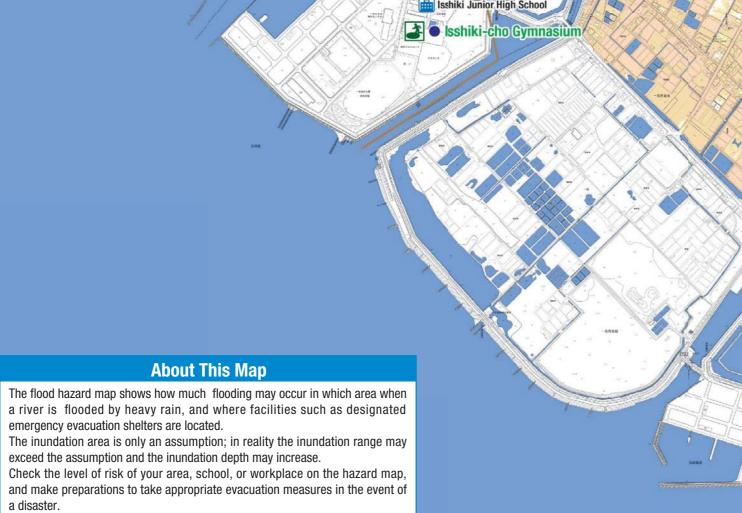
1.0**m~**

0.5**m∼** 1.0m

0.3**m∼** 0.5m

Less than 0.3m

3.0**m**



About Evacuation

Nishio City is expected to be inundated over a wide area in the event of a flood caused by the largest level of rainfall. If a typhoon or heavy rain is forecast, consider measures such as evacuating to

a relative or acquaintance's house in advance.

If you cannot evacuate to a designated emergency evacuation shelter, take action to save your life by evacuating to a building with two or more floors located in an area outside the flooding assumption area with a house collapse risk, etc. with an inundation depth of less than 3 m. If you live in a flooding assumption area with a house collapse risk, etc. or an area with an inundation depth of 3 m or more, evacuate in advance.

500m 0 100m 1:12,000