Nishio City 英語

Flood Hazard Map

2 Nakabata, Heisaka and Terazu Districts

Issued by: Nishio City River Harbor Section, Construction Department Phone: 0563-65-2151 Crisis Management Section, Crisis Management Bureau Phone: 0563-65-2137

Specifications of Expected Inundation Area and Expected Inundation Area Maps for Each River

This map shows the expected inundation area and expected inundation area maps when the following rivers are flooded: The expected maximum inundation area map and expected inundation area map show the areas and water depths that are expected to be inundated by the largest possible rainfall.

| Yahagi River system Yahagifurukawa River and Koda River basi (Yahagifurukawa River, Koda River, Sumi River, Ando River | |
|--|--|
| Published by Aichi Prefecture on September 30, 2019 Rainfall conditions: total rainfall along Yahagi River for 48 hours: 683 mm total rainfall along Koda River for 24 hours: 770 mm | |
| Kitahama River System Kitahama River basin (Kitahama River, Ninosawa River) | |
| Published by Aichi Prefecture on April 10, 2020 Rainfall conditions: total rainfall along Kitahama River for 24 hours: 836 mm | |
| Yahagi River System Otogawa River basin (Otogawa River) | |
| Published by Aichi Prefecture on March 26, 2021 Rainfall conditions: total rainfall along Otogawa River for 48 hours: 785 mm | |
| Toba River System Toba River basin (Toba River) | |
| Published by Aichi Prefecture on December 24, 2021 Rainfall conditions: total rainfall along Toba River for 24 hours: 836 mm | |
| | |

| Leyellu | | | | | |
|--|---|--|--|--|--|
| Designated emergency evacuation shelter (designated evacuation shelter) | Inundation record Area with a track record of flooding since 1989 | | | | |
| 🕹 Can be used in the event of a flood | | | | | |
| Limited in the event of a flood (There is a possibility of flooding in the event of a large-scale flood) | Flooding assumption area with a house collapse risk, etc. An area where houses are expected to collapse or the ground is eroded due to the | | | | |
| E School | | | | | |
| 🖄 City Hall / Branch Office | flow of water in the event of a flood. | | | | |
| Police Station/Police Box/Sub-Station | Expected Maximum Inundation Depth | | | | |
| 🚱 Fire Station | | | | | |
| Emergency Hospital | 10.0 m or above | | | | |
| | 5.0 ~ 10.0 m | | | | |
| Kindergarten / Nursery School | 3.0 ~ 5.0 m | | | | |
| Other Facilities | 1.0 ~ 3.0 m | | | | |
| | 0.5 ~ 1.0 m | | | | |
| Rainfall Observatory | 0.3 ~ 0.5 m | | | | |
| Water Level Measurement Site | Less than 0.3 m | | | | |

Underpass / Underground Passage

About This Map

The flood hazard map shows how much flooding may occur in which area when a river is flooded by heavy rain, and where facilities such as designated

emergency evacuation shelters are located. The inundation area is only an assumption; in reality the inundation range may exceed the assumption and the inundation depth may increase. Check the level of risk of your area, school, or workplace on the hazard map,

Hekinan City

and make preparations to take appropriate evacuation measures in the event of a disaster.

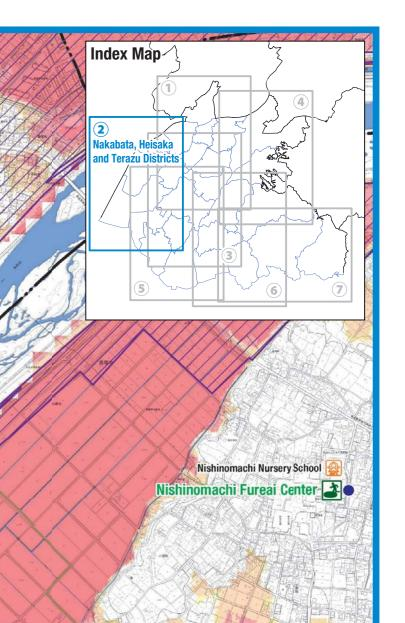
Date issued: March 2023

About Evacuation

Nishio City is expected to be inundated over a wide area in the event of a flood caused by the largest level of rainfall.

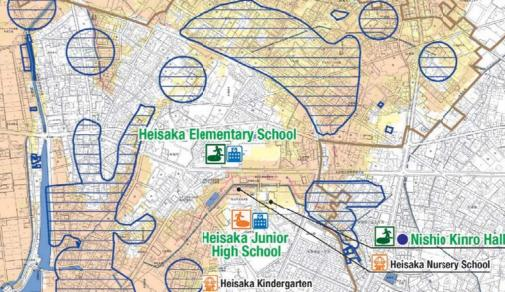
If a typhoon or heavy rain is forecast, consider measures such as evacuating to a relative or acquaintance's house in advance.

If you cannot evacuate to a designated emergency evacuation shelter, take action to save your life by evacuating to a building with two or more floors located in an area outside the flooding assumption area with a house collapse risk, etc. with an inundation depth of less than 3 m. If you live in a flooding assumption area with a house collapse risk, etc. or an area with an inundation depth of 3 m or more, evacuate in advance.

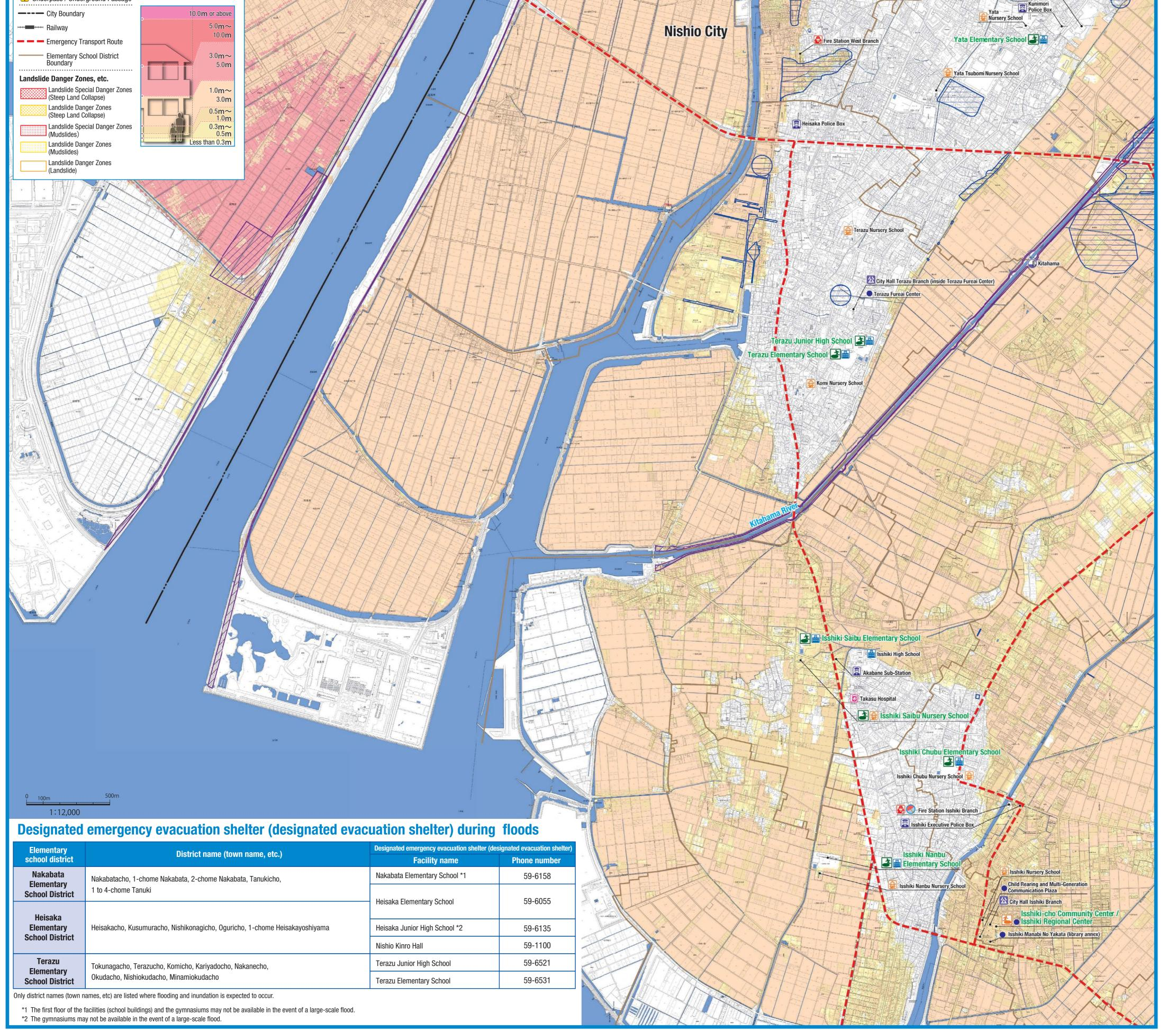


🖕 🔛 Nakabata Elem ntary School

Nakabata Nursery Sci







| 1 | • * | 17 | ,00 | \mathbf{n} |
|---|-----|-----|-----|--------------|
| | | I Z | .00 | JU. |

| Elementary | Elementary District name (town name, etc.) | Designated emergency evacuation shelter (des | signated evacuation shelter) |
|--|---|--|------------------------------|
| school district | | Facility name | Phone number |
| Nakabata Elementary | Nakabatacho, 1-chome Nakabata, 2-chome Nakabata, Tanukicho, | Nakabata Elementary School *1 | 59-6158 |
| School District | 1 to 4-chome Tanuki | – Heisaka Elementary School | 59-6055 |
| Heisaka Elementary School District | | Heisaka Lienieniai y School | 33-0033 |
| | Heisakacho, Kusumuracho, Nishikonagicho, Oguricho, 1-chome Heisakayoshiyama | Heisaka Junior High School *2 | 59-6135 |
| | | Nishio Kinro Hall | 59-1100 |
| Elementary | Tokunagacho, Terazucho, Komicho, Kariyadocho, Nakanecho, | Terazu Junior High School | 59-6521 |
| | Okudacho, Nishiokudacho, Minamiokudacho | Terazu Elementary School | 59-6531 |

